





ORGANIZED BY



HOSTED BY



— milanoserravalle — — milanotangenziali —



LiDAR - Mobile Mapping

Digital Twin-Based Maintenance and Monitoring for Road Infrastructure Solutions

ORGANIZED BY



HOSTED BY



— milanoserravalle

- milanotangenziali -

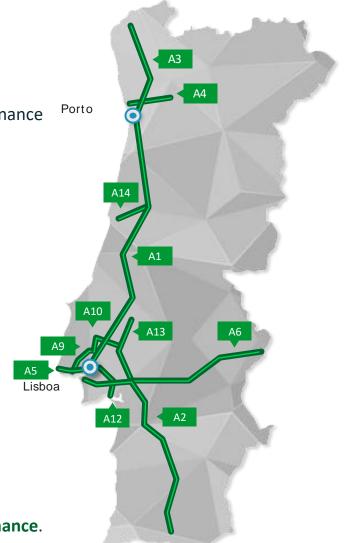


- Context
- LiDAR technology
- Objectives
- Vision
- Roadmap
- Projects
- Conclusions



Our network is distributed throughout the national territory, from north to south, with greater predominance in the central and northern coastal zone.

- **A1** (Lisboa / Porto) 297,4 km
- A2 (Almada / Algarve) 234,8 km
- A3 (Porto / Valença) 112,8 km
- **A4** (Porto / Amarante) 51,3 km
- **A5** (Lisboa / Cascais) 25 km
- A6 (Marateca / Caia) 157,9 km
- A9 (Circular Regional Exterior de Lisboa) 34,4 km
- A10 (Bucelas / Benavente) 39,8 km
- A12 (Montijo / Setúbal) 30,9 km
- **A13** (Almeirim / Marateca) 78,7 km
- A14 (Figueira da Foz / Coimbra) 39,9 km
- In the year 2000 was created a holding company dedicated to the technical areas, operation and maintenance.





The Brisa Group's vision is to be a leader in Portugal and a world reference, with a growing international presence, in the management of transport infrastructures and highly efficient and sustainable mobility solutions.

Pillars

Boost the core business

Highways

Amplify existing businesses

Via Verde ecosystem and technology

Search for new growth options

In Portugal and internationally

Transformation levers

Optimize the capital structure
Step up digital transformation and innovation
Achieve ESG objectives, anchored to Brisa's culture and business model
Prepare the macrostructure, governance, talent/capabilities and organizational health



Geospatial Department: Who are we?

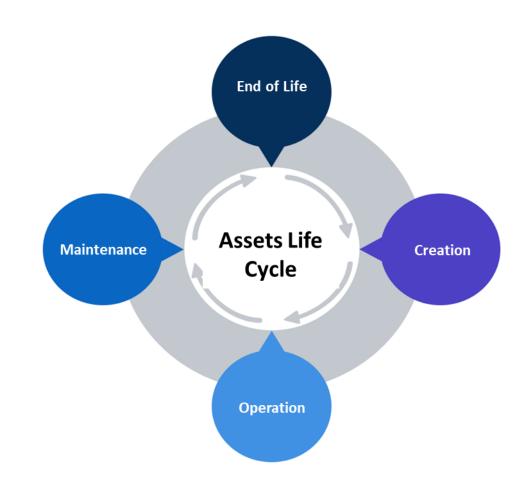
Our goal is to collect, manage and share **geospatial information.**





Geospatial Department: What do we do?

We contribute to Brisa Group's asset management strategy, based on **infrastructure digitalization.**











Leica TRKV00 MEO











Leica RTC360









Leica BLK2G0







Improving digital transformation and innovation

CURRENT STATUS

Georeferenced 2D asset inventory, available for consultation. Manual information updates, based on final blueprints.



KEY STEPS MISSING

GAP



DESIRED STATUS

Dynamic and cyclic information updates, integrated with the Field Service Management strategy. Development of 3D and predictive models of managed road assets, as well as **digital twin models**.

Consistent data acquisition method.

Periodic collections for comparative and predictive analysis of information.

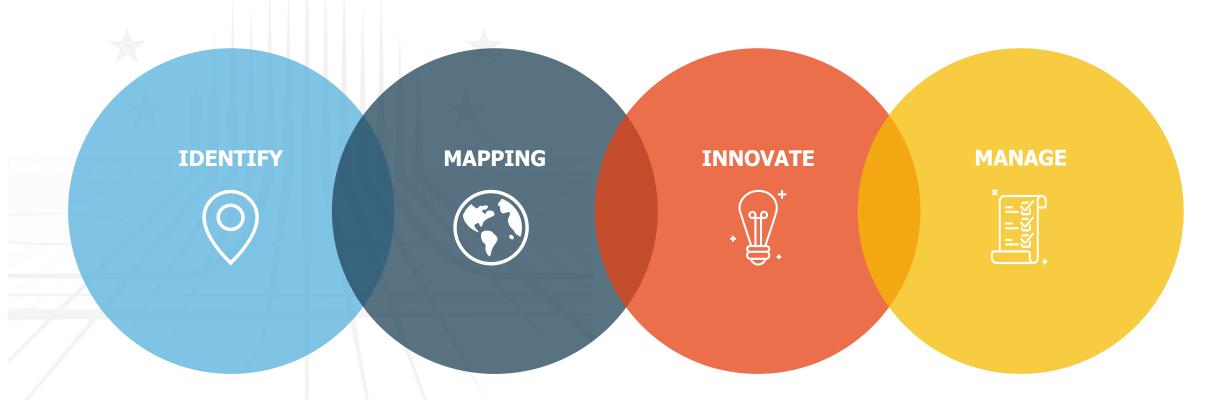
Digital copy of the asset (twin) to reduce human presence on the road.



Objectives

Contribute to simple, safe and sustainable mobility

Focus on reducing human presence on the road





Roadmap

Workflow digitalization











Step 0

Step 1

Step 2

Step 3

Step 4

PLANNING

DATA COLLECTION

DATA SHARING

3D models'

development and

point clouds made

available for analysis

DATA COMPARISON

Comparative assessment analysis, for quality assurance

ASSET MANAGEMENT

Data collection and framework definition regarding spatial scope and intended **KPIs**

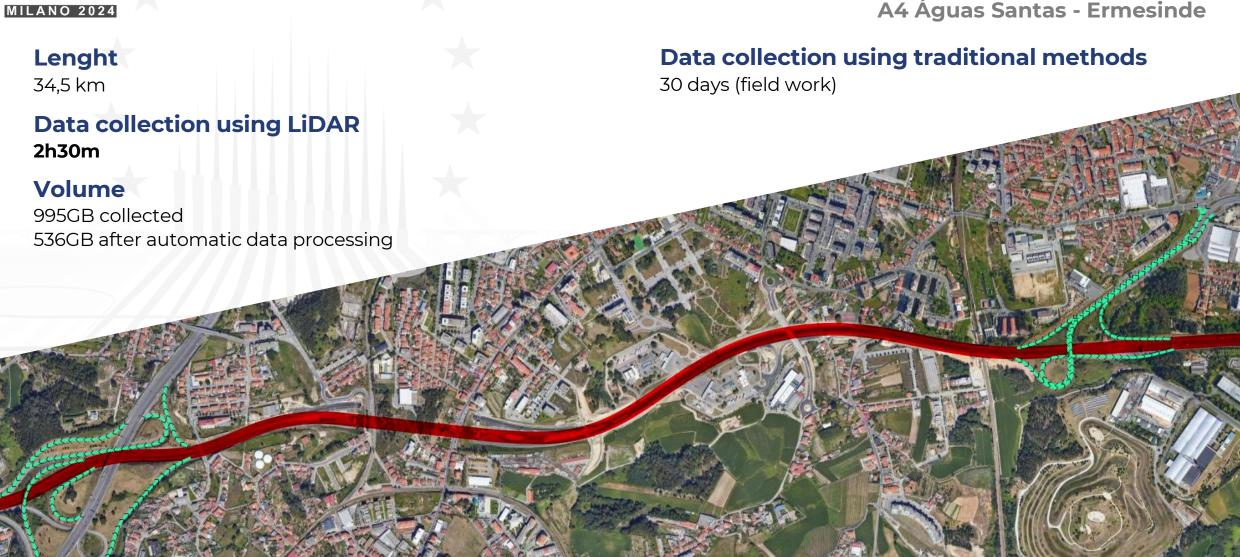
Onsite survey and data capture. Offsite data processing

Information available to support strategic decisions regarding asset condition and lifecycle



Pilot Project

A4 Águas Santas - Ermesinde





TRK700 NEO

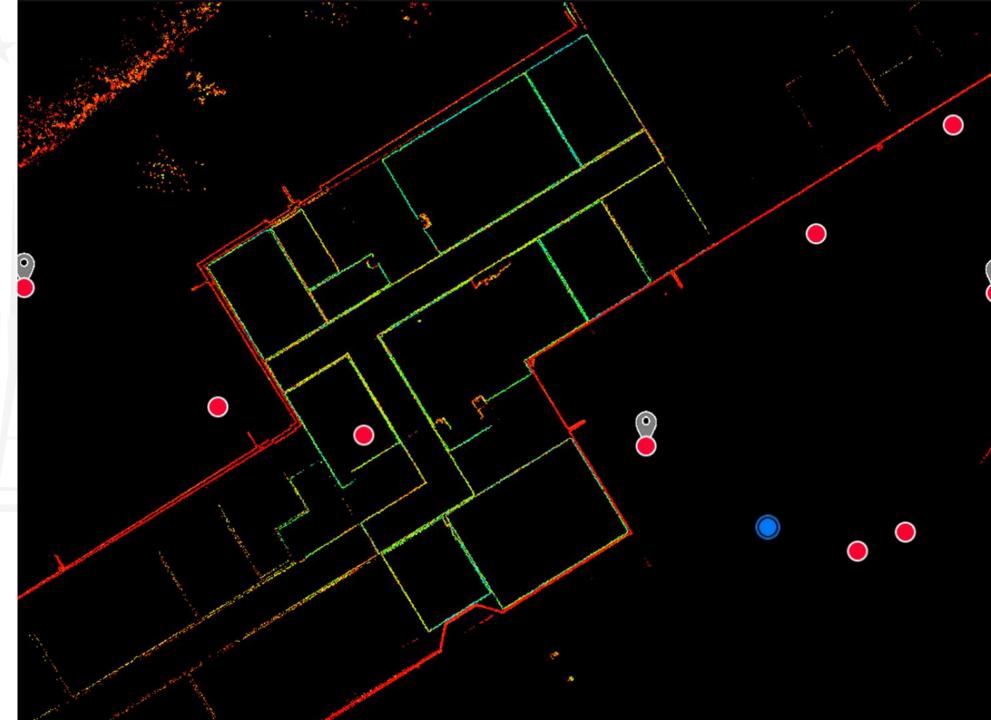






Leica BLK2GO







Leica RTC360







Conclusions

Benefits

Safety

Reduced human presence on site thus reducing accidents

Internationalization

Rapid awareness of new assets in a context of growth into new markets/geographies

Extra
Potential
Value
Creation

Asset Management/Digitalization

Serving as the basis to develop Digital Twins

Sustainability

Information on vegetation volume, allowing carbon sequestration quantification

Project with added value and potential for value creation



THANK YOU

GRAZIE

Tiago Santos tiago.santos@brisa.pt +351 930568233





HOSTED BY



— milanoserravalle — — milanotangenziali — **ORGANIZED BY**

