





ORGANIZED BY



HOSTED BY







A comprehensive National Road Traffic Model for the simulation of passengers and freight transport

Lucia Maletti – TECNE Gruppo Autostrade per l'Italia

ORGANIZED BY



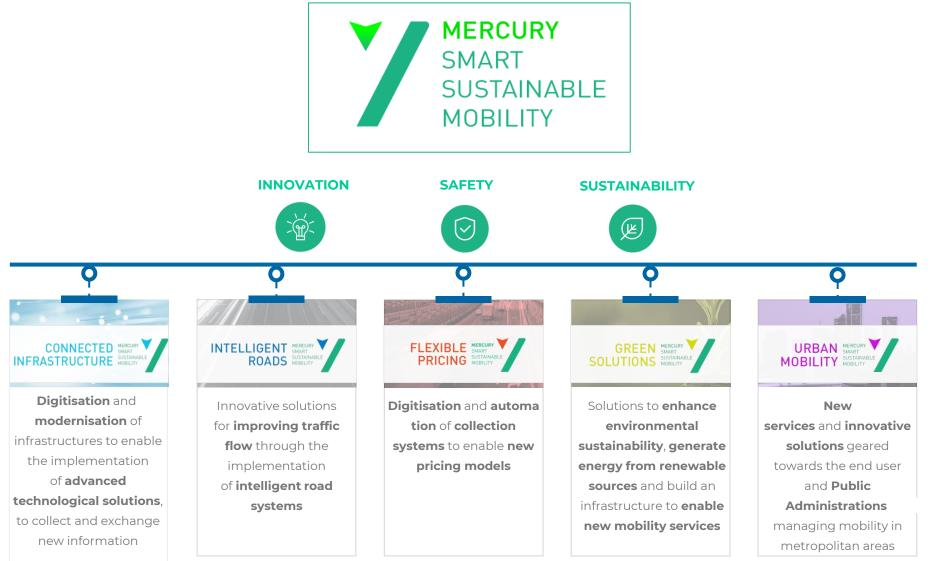
HOSTED BY



Mercury Programme

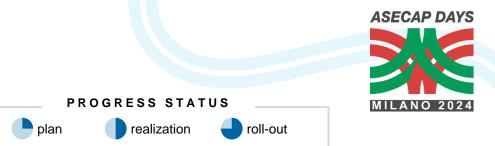
Smart Sustainable Mobility



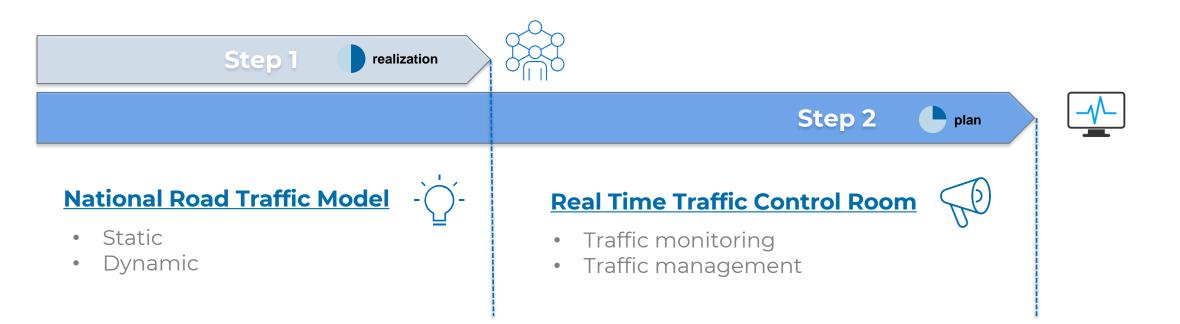


Mercury Programme

Smart Sustainable Mobility









A new powerful DSS





Examples of use cases



The National Road Traffic Model: tool to answer planning and management questions across the whole national network, both on highways and lower level roads.

Supply changes:

- Impact of worksites on traffic
- Opening/decommissioning of toll stations
- Road extensions (3°, 4°, 5° lane)
- New construction of highways or roads
- Impact of closures due to unpredictable events
- Re-routing simulations

Demand and cost changes:

- Variations in trips generation and attraction of a specific zone or point of interest
- Evaluation of new tolling policies

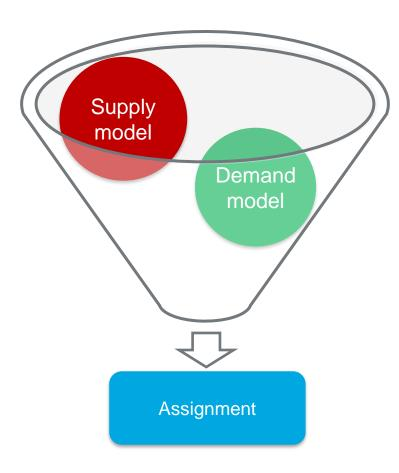


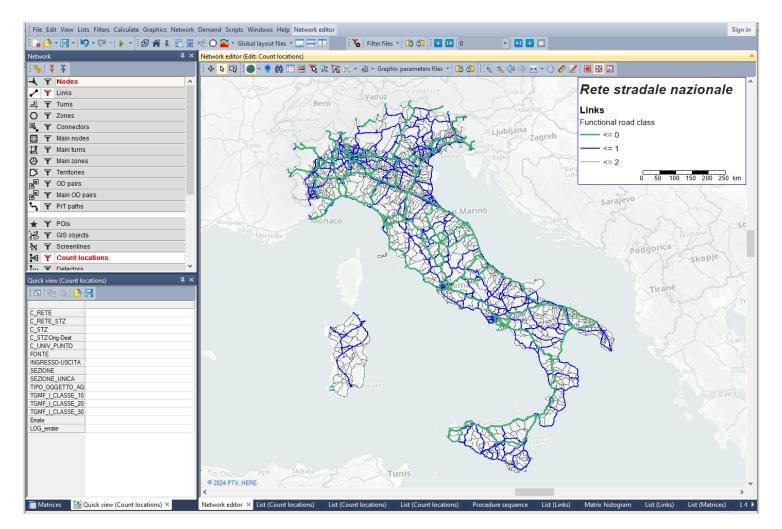
ASECAP DAYS

What is the National Road Traffic Model

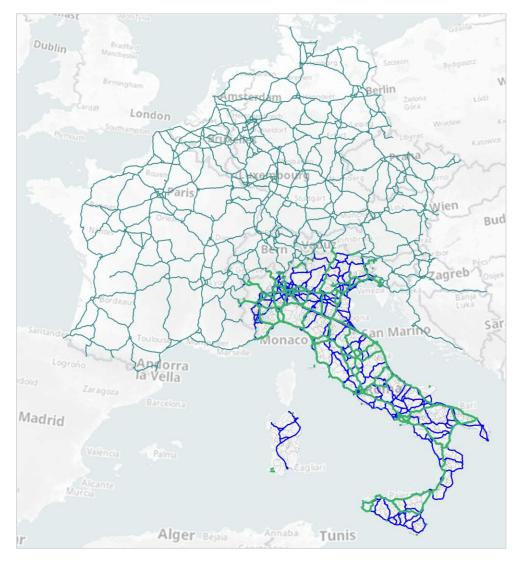
Technical features







Supply model

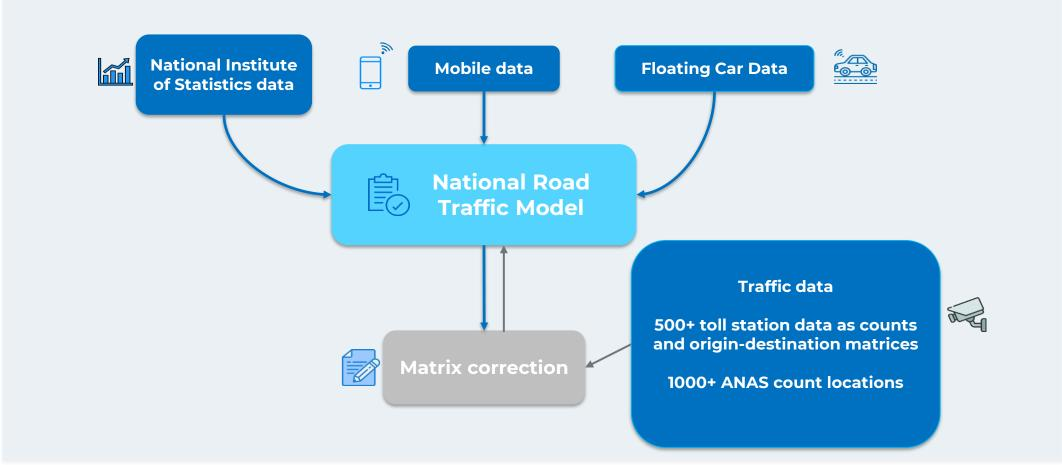




- Complete representation of **national road network**, including islands, and highways
 European network
- Detailed description of geometrical and functional link features
- Classification by territorial context and TEN-T
 corridor

Technical features: demand model, assignment model and matrix correction



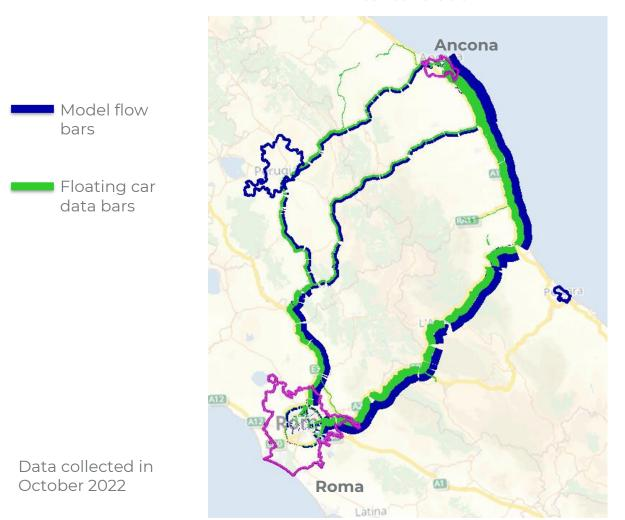




A focus on path choice model calibration



After calibration



Before calibration

Roma

Ancona

RAT 1



Output



OD matrices

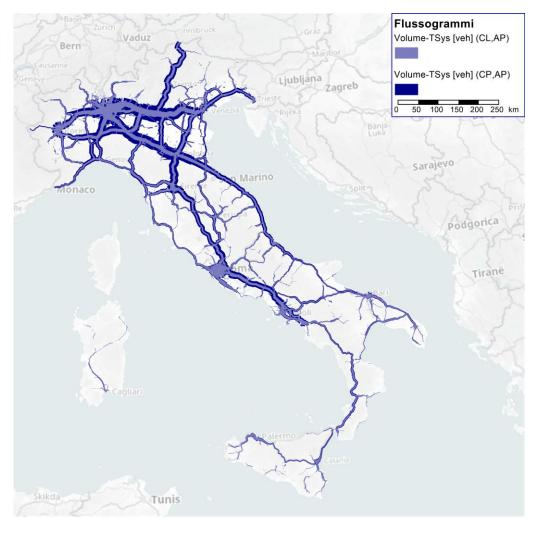
- Average winter day / average July holiday
- Peak hour of the average winter day
- 24-hour matrices of the average winter day / average July holiday

Assignment results

- OD paths static
- Traffic volume and congested travel time static
- For each time interval: flow, density, speed, portion of link in congestion (queue length) dynamic

KPI

- Vehicles*km
- Vehicles*h
- Statistics by road type, territorial context, TEN-T corridor







THANK YOU GRAZIE

Lucia Maletti lucia.maletti@tecneautostrade.it + 39 3420781215





HOSTED BY

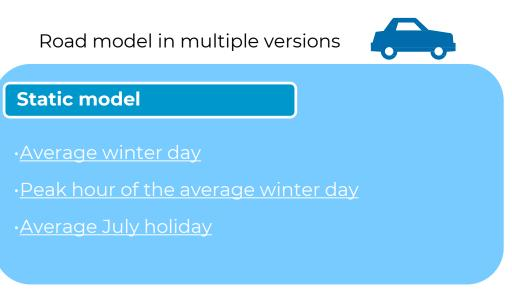


— milanoserravalle — — milanotangenziali — ORGANIZED BY



Technical features





Dynamic model

Dynamic 24h model of the average winter dayDynamic 24h model of the average July holiday





ASECAP DAYS



External zones:

- France (NUTS 2)
- Belgium (NUTS 1)
- Luxembourg (NUTS 2)
- Netherlands (NUTS 1)
- Germany (NUTS 1)

- Austria (NUTS 2)
- Slovenia (NUTS 2)
- Croatia (NUTS 2)
- Czech Republic (NUTS 2)

NUTS: aggregation level according to the Nomenclature of Territorial Units for Statistics

Internal zones:

- Municipality level (circa 3,100 zones)
 - Aggregations for less dense territories and remote areas
 - Disaggregations for the most dense areas (Roma, Milano, Napoli...)
- Main logistics hubs (58 ports, 24 freight terminals, 25 civil airports)
- <u>23 road border crossings</u>
- <u>Major Italian islands</u>