Asecap Days 2017

GIS Apps as a business enabler examples from Hellastron members

Giorgos Kiousis Head of ITS working group, HELLASTRON

Hellastron Network





Information classes of a Tollway GIS

Geometry

- Aerial photography
- 3D Mapping / drones
- As Built CAD drawings

Assets

cameras, loops, signage, speed limit zones, shaft covers, guard rails, safety barriers, fencing, road markings, sound barriers, irrigation network, power network, power transformers, generators etc.

Fused Data

- Meteo
- Environmental
- Noise
- Geology
- Incidents
- Failures
- Traffic counts
- etc.





Info digitization and visualization



Coupling the digital map with video, images and assets

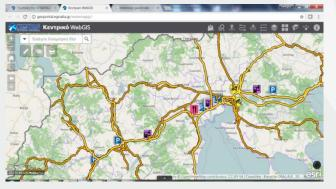


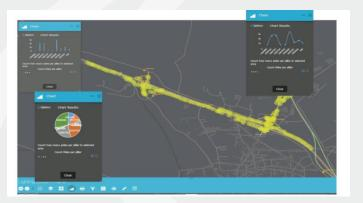




GIS portals



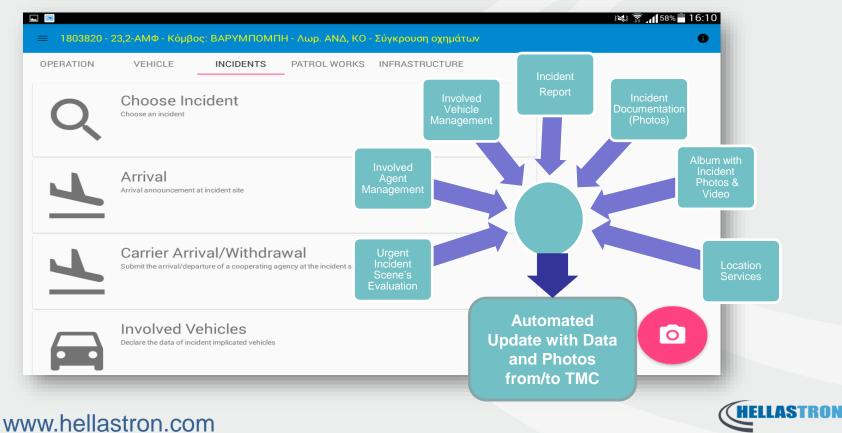




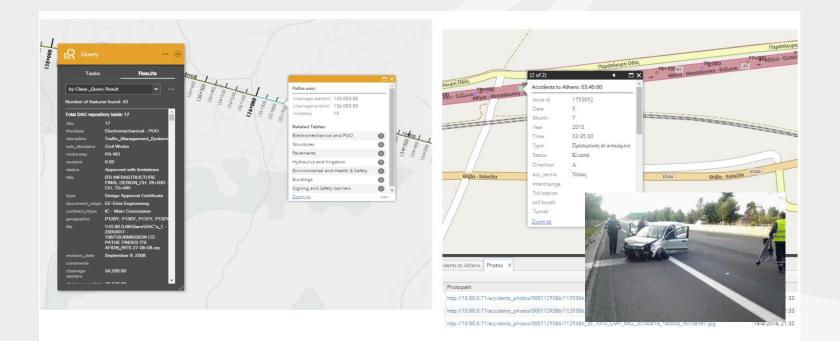
- Application templates
- Web services



Ex #1 – Incidents management

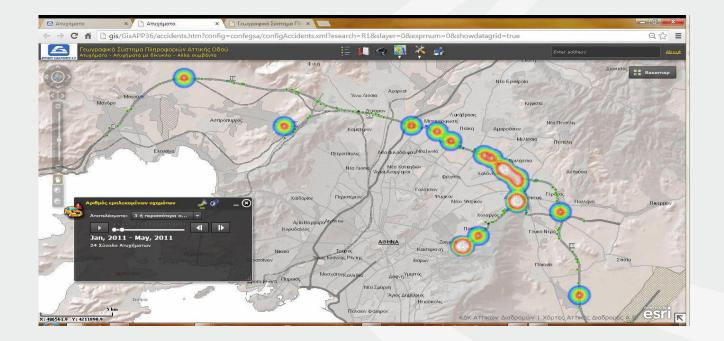


Ex #1 – Incidents management



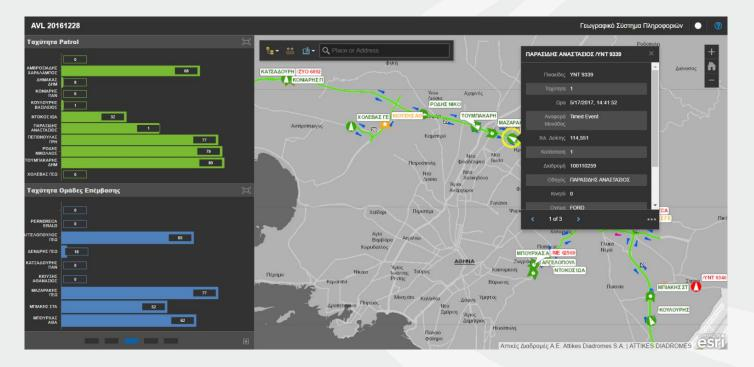


Ex #2 - Black spots analysis



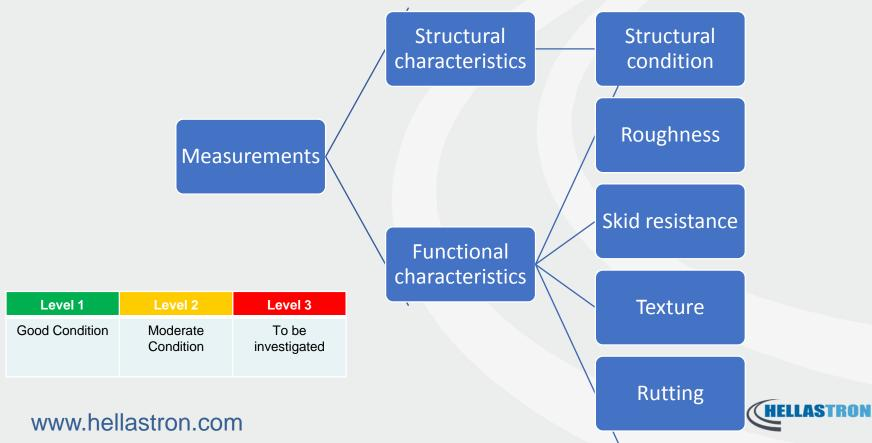


Ex #3 – Driving Behavior

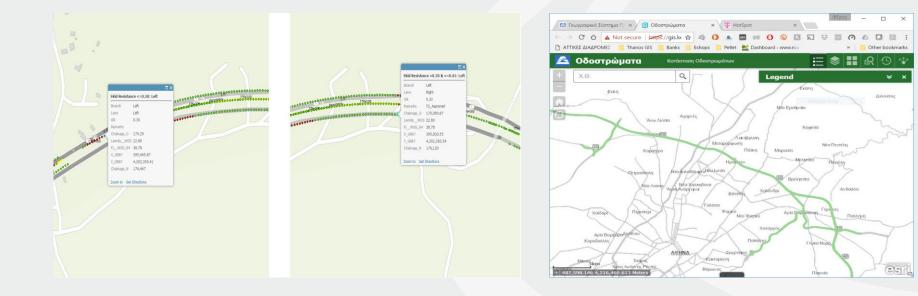




Ex #4 – Pavement condition monitoring

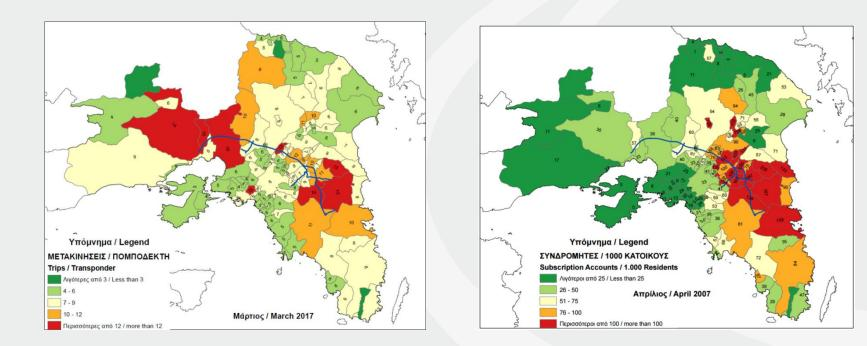


Ex #4 – Pavement condition monitoring





Ex #5 - Customer base analytics





Thank you !

Giorgos Kiousis Head of ITS working group, HELLASTRON